VERDE CATALINA TOWNHOMES PLANNED AREA DEVELOPMENT

Prepared for:

Verde Catalina Townhomes Located near the northeast corner of Magee and Oracle Roads

Prepared by:

Town of Oro Valley 11000 N. La Canada Drive Oro Valley, AZ 85737

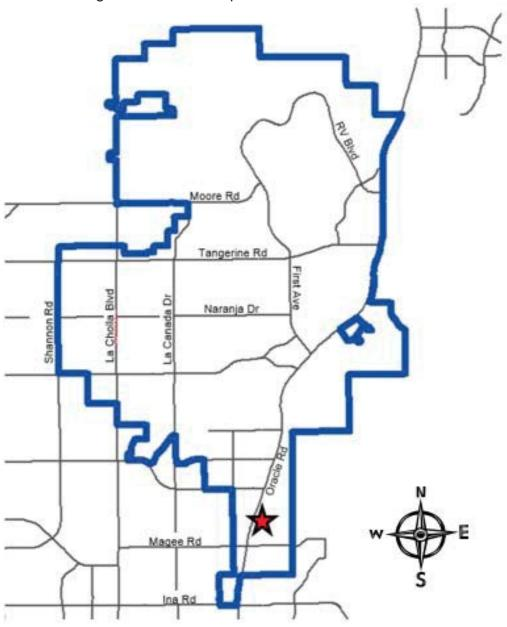
I. Site Analysis	
A. Project Overview	2
B. History	4
C. Existing Land Uses	4
1. Existing Zoning	4
2. Existing Land Uses	4
II. Land Use Proposal	
A. Permitted Land Uses	6
III. Development Standards	
A. Perimeter Setbacks	6
B. Building Setbacks	6
C. Building Height	6
D. Lot Density Coverage	6
E. Detached Accessory Structures	6
F. Lot Size	7
G. Other Provisions	7
IV. List of Exhibits	7
Exhibit 1: Regional Location Map	8
Exhibit 2: Aerial Map	9
Exhibit 3: Zoning Map	10
Exhibit 4: Subdivision Plat	11

I. Site Analysis

A. Project Overview

The Verde Catalina Townhomes Planned Area Development (PAD) encompasses approximately 26.3 acres of developed land located on the east side of Oracle Road, approximately 700' north of the Magee and Oracle Roads intersection. See Exhibit 1: Regional Location Map.

Exhibit 1 – Regional Location Map



The purpose of the Verde Catalina Townhomes PAD is to establish development standards for the existing site conditions and future expansions. The PAD will affect new construction and will not change the residential characteristics of the property. See Exhibit 2: Aerial Map.

Exhibit 2: Aerial Map



B. History

The existing townhomes were developed in the 1970's and under Pima County's Suburban Ranch (S-R) zoning district. This zoning district is intended for large single-family residential lots. At the time of construction, the townhomes did not meet both the minimum building setbacks and lot size requirements prescribed by Pima Count's S-R zoning designation.

In 2003, the property was annexed into the Town of Oro Valley and translated to the Town's R1-144 (Single-Family/144,000 sq. ft. minimum lot size) zoning district. The new zoning district did not resolve the previous zoning issues (i.e. building setbacks and lot sizes) because state law required that the Town zoning (R1-144) be equivalent to the property's former zoning classification (S-R) under Pima County.

The previous land use approvals for the property include:

Pima County

C08-71-5 – Subdivision Plat

Town of Oro Valley

- Ordinance No. (O) 03-09 Annexation
- Ordinance No. (O) 03-32 Translational Zoning

C. Existing Land Uses

This section identifies the existing zoning and land uses on the property and adjacent parcels.

1. Existing Zoning (See Exhibit 3 – Zoning Map)

Onsite: From R1-144 to Verde Catalina Townhomes PAD

North: R-6South: C-2East: R1-36

West: R-S and C-2

2. Existing Land Uses

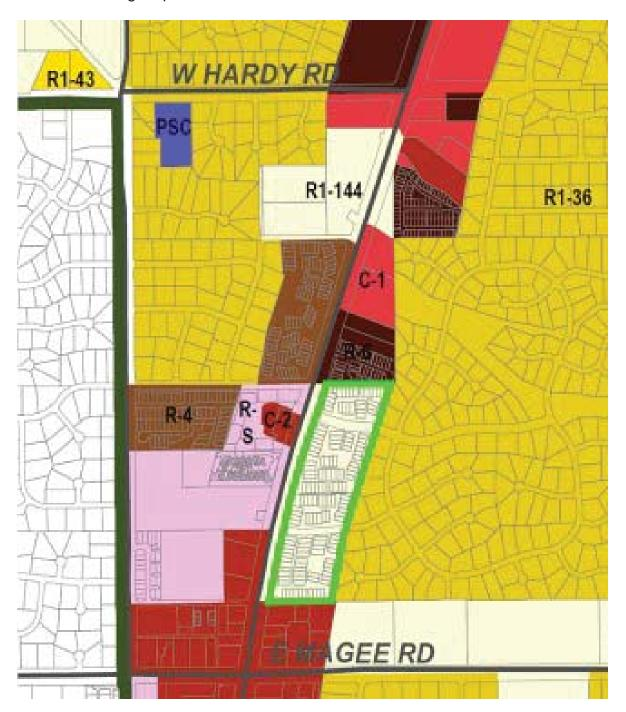
o Onsite: Townhomes with minimum 3,200 sf. lots

North: TownhomesSouth: Commercial

East: Single-family detached homes

West: Commercial, condominiums and apartments

Exhibit 3: Zoning Map



II. Land Use Proposal

A. Permitted Uses

- 1. Townhouse residential developments.
- 2. Other permitted uses listed under the R-4 (Townhouse Residential District) zoning designation of the Oro Valley Code Revised.

III. Development Standards

A. Perimeter Setbacks

Perimeter setbacks shall be maintained as follows:

- 1. From the property line of any R-1 district: Twenty-five (25') feet
- 2. From the property line of any district other than R-1: Ten (10') feet

B. Building Setbacks

- 1. Front, sides and rear: Zero (0)
- 2. Ten (10') feet in between buildings

C. Building Height

1. Eighteen (18') feet, 1-story

D. Lot Density Coverage

- 1. Expansions into the front yard: May be permitted with an approval by the Planning and Zoning Administrator and the Town Engineer provided that there are no issues with site visibility triangles, traffic circulation and existing significant vegetation.
- Expansions into the rear yard: Each lot shall maintain a minimum of two hundred fifty (250) square feet of uncovered living space in the rear yard.

E. Detached Accessory Structures

- 1. See above setback and height provisions.
- 2. Detached accessory buildings shall not exceed the height of the main building nor be any closer to the front lot line than the main building.

- **F.** Lot Size: The minimum lot size shall be 3,200 square foot in area.
- **G. Other Provisions:** Where standards are not specified, the Oro Valley Zoning Code Revised shall govern the development.

IV. List of Exhibits

Exhibit 1: Regional Location Map

Exhibit 2: Aerial Map Exhibit 3: Zoning Map

Exhibit 4: Subdivision Map

Exhibit 1: Regional Location Map



Exhibit 2: Aerial Map

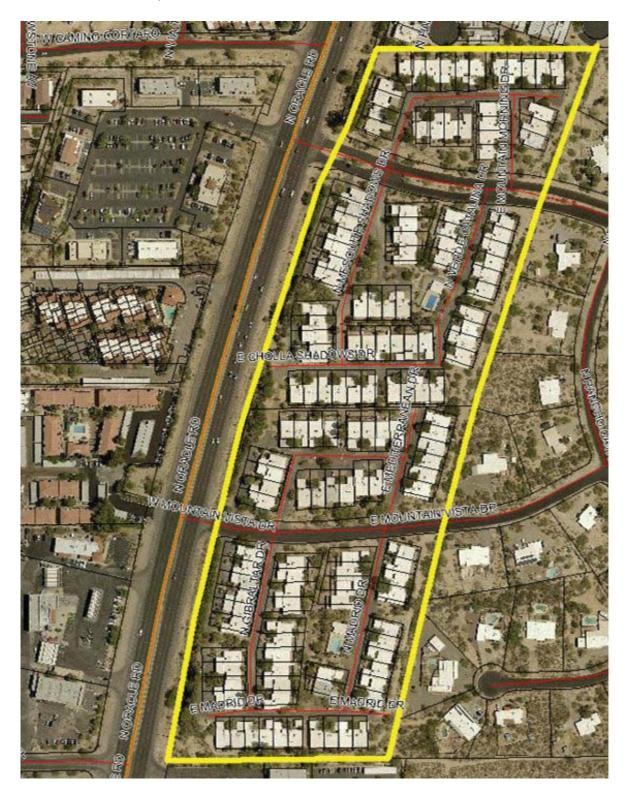


Exhibit 3: Zoning Map

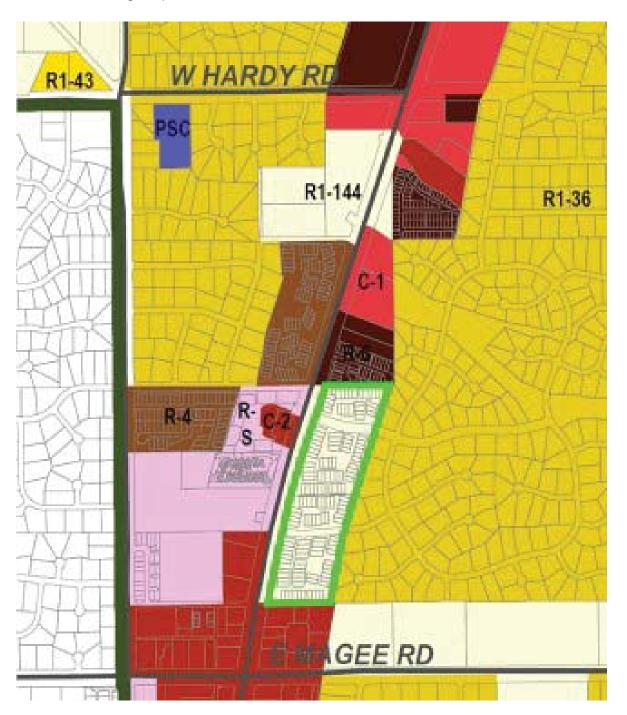
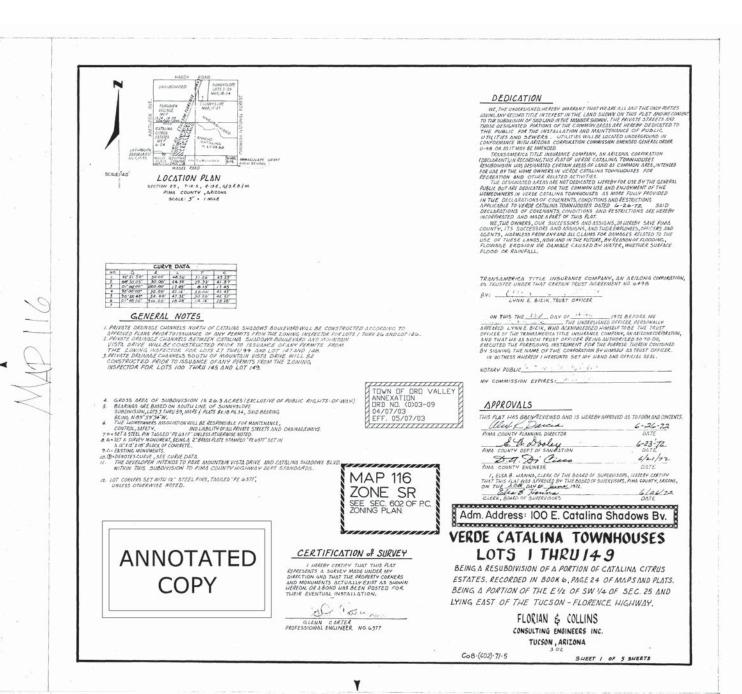


Exhibit 4: Subdivision Plat



11

